
Hurricanes, Coastal Restoration and Climate Finance for Small Islands

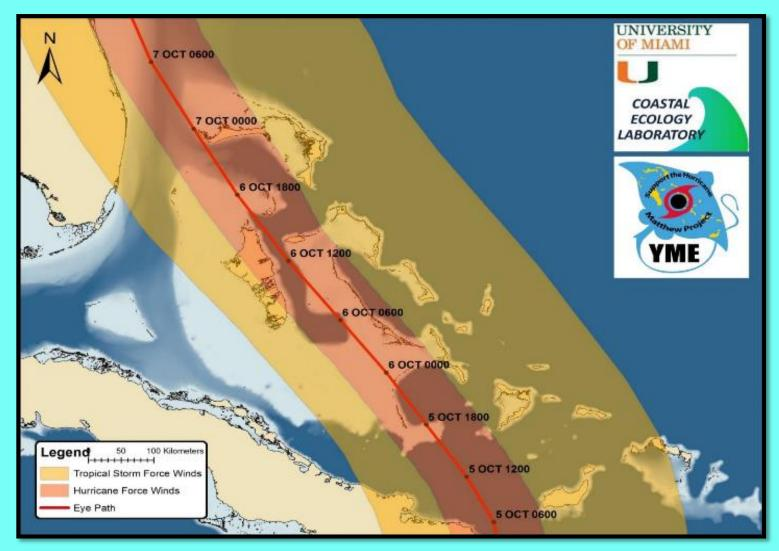


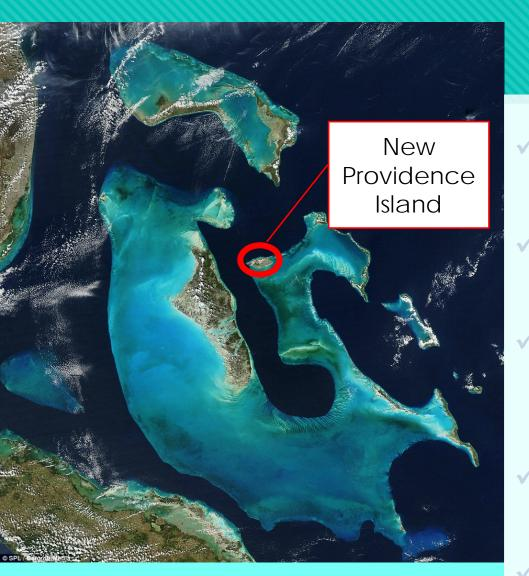
KATHLEEN SULLIVAN SEALEY



Hurricane Matthew battered The Bahamas from October 5th through the 6th, 2016 as Category 3 and 4 hurricane.

The islands that Hurricane Matthew directly hit were Great Exuma, New Providence, Andros, and Grand Bahama.





THE COMMONWEALTH OF THE BAHAMAS IS A SIDS

- 1273 Islands, rocks and cays
 - Flat carbonate sediment environment.
 - 13, 940km² of island territory, < 10% of bank area
 - Capital: Nassau, located on New Providence
 - Population: 325,000

THREE MAJOR HURRICANES IN THREE YEARS IMPACTING TEN ISLANDS



Population: 267,000 (68% of total population) Total area: 207.2 km² HIGH DENSITYOF PEOPLE 1,289 persons per km²



Growing Crisis for The Bahamas



SIDS AND THE 2030 AGENDA



8 DECENT WORK AND ECONOMIC GROWTH



WHAT HAS HAPPENED TO OUR COASTS?

1. HOW DO WE ASSESS THE DAMAGE TO THE COASTS?

2. HOW CAN WE BUILD CAPACITY TO ADDRESS THE UN 2030 AGENDA?

3. HOW CAN WE FUND THE RESTORATION NEEDED TO BUILD RESILIENCE FOR ALL BAHAMIANS?

Research Goal

Create a decision-making tool for coastal investment for restoration that aims to reduce the vulnerability of Bahamian communities..

Explore the investment conditions to support a Catastrophe Bond Market for coastal restoration aimed at community protection

RAPID HURRICANE IMPACT ASSESSMENT



BUILDING DAMAGE RANKINGS - CONTINUED

Examples of Building Damage:



Building Damage Ranking 5: Half of the house is gone, which is classified as wall structure failure and roof structure failure.



Building Damage Ranking 5: The roof structure is damaged. The right-most portion of the house is missing the roof entirely. Several windows were blown out and the door appears to be missing.



Building Damage Ranking 4: The roof structure is intact, but there is extensive roof sheathing damage. There is no visible window/door breakage. There is partial wall structure failure, but not enough to classify as a 5.



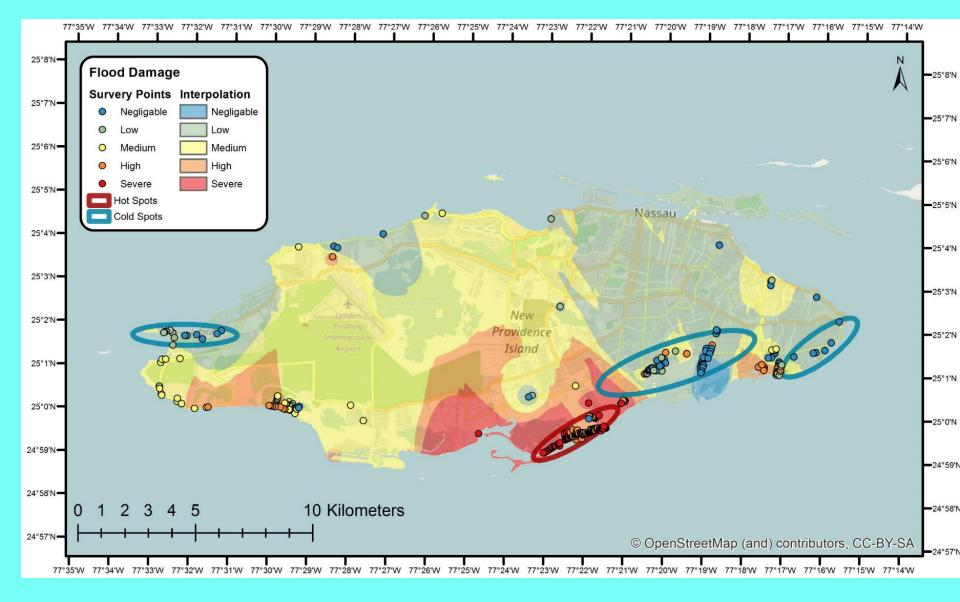
Building Damage Ranking 3: There is major roof cover loss (over 20%) that must be covered to prevent leaks. This is evident by the blue tarp on top. There are no visibly broken windows and doors.

Building Damage Ranking 2: The house is in good condition and was minimally affected. The only damage sustained was the loss of a few shingles, which is less than 20% of the roof cover.


Building Damage Ranking 1: This house exhibits no visible damage following Hurricane Matthew.

A Spatial Database was constructed using natural communities, coastal geomorphology, coastal neighborhoods and infrastructure.





FLOOD DAMAGE



WHAT HAS HAPPENED TO OUR COASTS?

LOSS OF ECOSYSTEM SERVICES THAT INCLUDE

- LOSS OF COASTAL STABILITY
- DEGRADATION OF
 WATER QUALITY
- LOSS OF BIOLOGICAL
 DIVERSITY
- INCREASED FLOODING
 OF PROPERTY



South Beach Estates East

South Beach Road

Jordan Prince Williams 2 Zion Bivd Juasmine Gardens Ω Malborough Subdivision ☆

Hollywood Subdivision

Seymour Close

Stwincent-Ro

Summer Haven Estates Sea link Drive Rosedale

Carmen Close

South Beach Estates West

Faith Gardens

Tranquile Gardens

Pastel Gardens

Google Earth

lmage © 2017 DigitalGlobe

C.V Bethel Highschool

South Beach Constituency

Map showing the South Beach constituency and it's Subdivisions.

Independence Subdivision

Legend

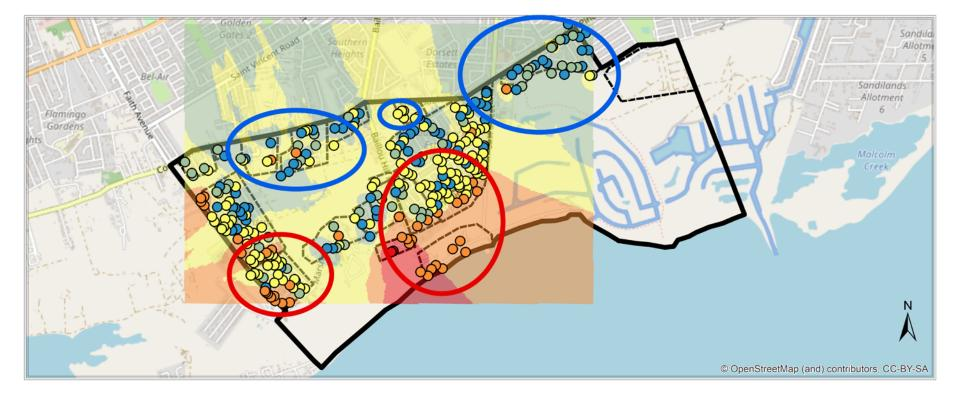
Area of SubdivisionsSchoolsSubdivisions

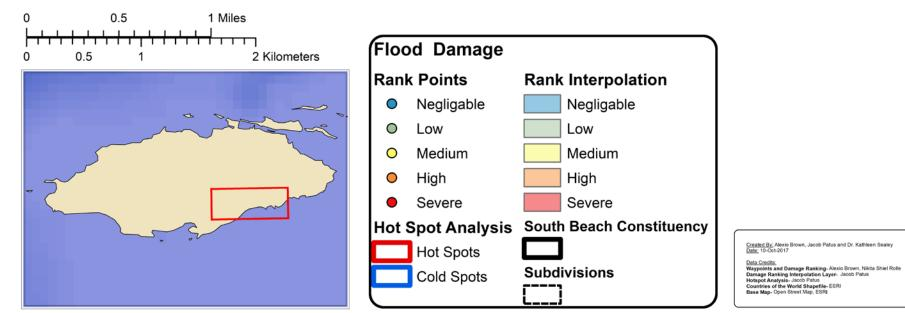
1 km

N



Who are the Residents of South Beach?





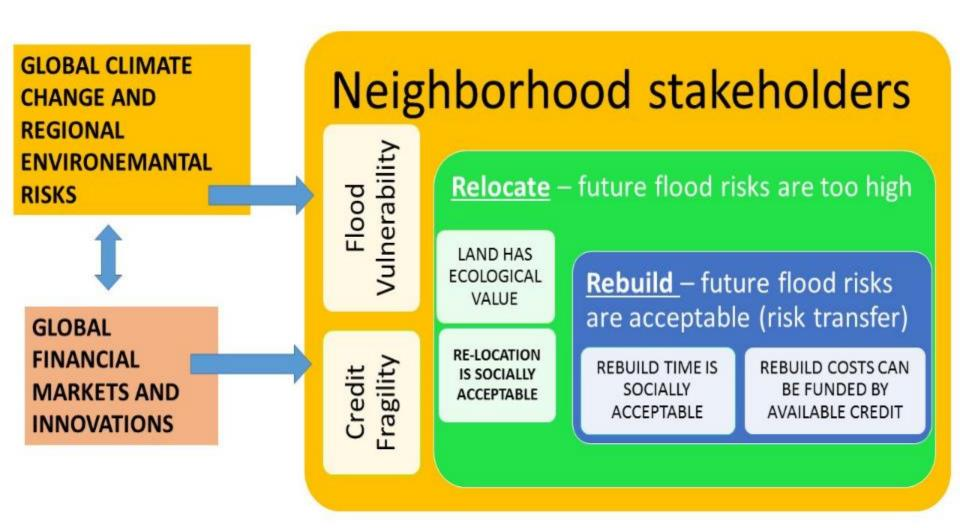
Cost of Rebuilding after Hurricane Matthew

Approx. #of houses in South Beach	Average total Sqft.	Average Rebuild Value	Rebuild Total (\$US)
1,785	2190	\$ 438,000	\$ 461,279,700



*Current Bahamas Building Code at BD \$200/Sqft.

WILL HOME OWNERS RE-BULD OR RE-LOCATE ?



South Beach

Legend

Coastal Segements of South Beach

A N

Google Earth

mage © 2017 DigitalGlobe © 2017 Google mage © 2017 CNES / Airbus Poorly Managed Coastline Illegal dumping Sand Mining and removal of dunes Filled Wetlands Invasive Australian Pines



14 W



Project			Cost per Linear Meter (\$US)
Saunders Beach Restoration	Groynes	\$1,182	\$3,900

South Beach = \$5,420,000



Project	Structure/Service	Cost per Linear Feet (\$US)	Cost per Linear Meter (\$US)
Bakers Bay	Invasive Tree removal Dune Restoration Artificial reefs	\$378	\$1,230

Insurance, re-insurance, & catastrophe bonds, are novel ways for diversifying investments BUT these instruments are driven in a BUSINESS ENVIRONMENT.

Environmental risks are known but poorly articulated to investors in terms of recovery and restoration costs.

MODERN FINANCE aims to reduce risk for investments through diversification

CREDIT DRIVES LAND USE CHANGE 3

NATURAL WETLAND SYSTEMS ARE DRIVEN IN SOME PART BY THE FINANCING AVAILABLE FOR COASTAL DEVELOPMENT AND REAL ESTATE VALUES

FINANCIAL SYSTEMS ARE DRIVEN IN SOME PART BY NATURAL DISASTERS LIKE FLOODS THAT REQUIRE EXTENSIVE REBUILDING

2

4

NATURAL DISASTERS LIKE HURRICANES/ FLOODS DRIVE RESTORATION INVESTMENT

Catastrophe or "Cat" Bonds

- Cat bonds provide collateralized (re)insurance usually protecting against low-frequency / high severity natural catastrophe events.
- Cat bonds are motivated by weather-related losses, or fear of the possibility
- O Cat Bonds are required by investors or the Government
- O Cat Bonds require KNOWN and documented costs associated with a disaster = known financial risk

\$21.8 MILLION IN COASTAL RESTORATION TO PREVENT \$461 MILLION IN REPAIRS TO PROPERTY

RISK ASSESSMENT for catastrophic events must account for linked natural and human systems

GET INVOLVED!



Partnerships with scientists and community-base groups can provide valuable support for coastal restoration cost- benefits for small communities.

Acknowledgments to our Funding and Partners:

- JACOB PATUS, ALEXIO BROWN, ELLERY LENNON, NIKITA SHEIL-ROLLE, ERIC STROBL, RAY KING BURCH and CAITLIN CAMERANA
- FUNDING FROM : The Waitt Foundation Rapid Ocean Response Grant; University of Miami College of Arts and Science Pilot Project Grant; University of the West Indies Cave Hill Campus and Young Marine Explorers Nassau

